

PARCEL INFORMATION	
APN	02674112
ESTIMATED ACREAGE	0.9400
ESTIMATED SQ. FT.	40946.4000
SITUS ADDRESS	1412 CAPITOLA RD
SITUS CITY STATE ZIP	SANTA CRUZ, CA 95062-2911
OWNER NAME	Data not Publicly Available
OWNER ADDRESS	Data not Publicly Available
OWNER CITY STATE ZIP	Data not Publicly Available
HOME OWNER EXEMPTION	
ASSESSOR USE CODE	930
ASSESSOR USE CODE DESCRIPTION	930-VACANT CITY LAND
MAP BOOK	026
TAX CODE AREA	82-040
LAND USE & C	SENERAL PLAN
ZONING	C-1
200ft of CA ZONING	No
ADJACENT TO TP ZONING	No
GENERAL PLAN DESIGNATION	C-N
GENERAL PLAN DESIGNATION DESCRIP.	Neighborhood Commercial
GENERAL PLAN FUTURES	n/a
GENERAL PLAN PUBLIC FACILITIES	n/a
GENERAL PLAN PUBLIC FACILITIES DESCRIP.	n/a
GENERAL PLAN PARKS	n/a
GENERAL PLAN SPECIAL COMMUNITIES	n/a
GENERAL PLAN SPECIAL COMMUNITIES DESCRIP.	n/a
GENERAL PLAN BOUNDARIES	LIVE OAK
GENERAL PLAN SCENIC AREAS	n/a
WITHIN RURAL SERVICES LINE	No
WITHIN URBAN SERVICES LINE	Yes
ARCHEOLOGICAL RESOURCES	No
EXISTING PARKS	n/a
AIRPORT CLEAR ZONES	n/a
AGRICULTURAL RESOURCES	n/a
NO SHOOT AREAS	8.28.030(B)
COASTAL ZONE	No
COASTAL ZONE RESIDENTIAL EXCLUSION	n/a

DISCLAIMER: The maps and tabular data used on this web site have been compiled from many different sources. The accuracy of the individual map layers varies significantly, and some layers do not align exactly with others. In the urban areas, the parcel maps are generally accurate within five to ten feet of their true geographic coordinates, but in the rural areas, the maps may be accurate to only within three hundred feet. Due to the limitations of the mapped information, field studies and information from site inspections may be used to supplement or replace mapped information. With these limitations, the County of Santa Cruz disclaims any responsibility for the accuracy or correctness of the maps and data. This disclaimer is exclusive and in lieu of any warranties, fitness for particular purpose, and/or any other type of warranty, whether expressed or implied. The maps and data available at this site reflect mapped land use information as provided by the Santa Cruz County Planning Department. You are advised to contact the Santa Cruz County Planning Department (Zoning Counter at 454-2130, afternoons only) for further explanation of the land use regulations for a particular designation.

*Sphere of Influence

Page 1 Date 11-19-2019 16:59 hours

COASTAL ZONE APPEAL JURISDICTION	n/a	
CODE COMPLIANCE AREA	CCA-MID COUNTY	
PLANNER TEAM AREA	MID COUNTY-PLANNING TEAM AREA	
ENVIRONMENTAL PLANNER TEAM AREA	North Coast & Live Oak	
SPECIAL DESIGN REVIEW	n/a	
BUILDING INSPECTION AREA	BLDINS-AREA3	
400 ft. INDEX GRID	105-400GRID	
USGS GRID	SOQUEL-USGS	
AIRPORT INFLUENCE AREA	No	
PLACEHOLDER	n/a	
BIOTIC AND WAT	FER RESOURCES	
TIMBER RESOURCES	No	
GRASSLANDS	No	
RIPARIAN WOODLANDS	No	
BIOTIC RESOURCES	No	
SPECIAL FOREST	No	
SANDHILL HABITAT	n/a	
SANDHILLS IPHCP	n/a	
FISHERY RESOURCE	n/a	
GROUND WATER RECHARGE	No	
BASINS	Soquel	
WATERSHEDS	Arana-Rodeo	
RESERVOIR PROTECTION	No	
WATER SUPPLY WATERSHED	No	
LEAST DISTURBED WATERSHED	No	
STREAM NAME	n/a	
STREAM TYPE	n/a	
LAKE NAME	n/a	
EVAPO-TRANS	39	
SCHOOL DISTRICTS & C	SCHOOL DISTRICTS & COUNTY SERVICE AREAS	
HIGH SCHOOL DISTRICT	Santa Cruz High School District	
BOARD OF EDUCATION TRUSTEES	Board of Education Trustee Area 2	
SAN LORENZO TRUSTEES	n/a	
PAJARO VALLEY TRUSTEES	n/a	
SCHOOL DISTRICT	Live Oak	
CABRILLO COLLEGE TRUSTEES	Cabrillo College Trustee Area 3	
SANTA CRUZ CITY TRUSTEES	Santa Cruz City Schools Trustee Area 2; Santa Cruz City Schools	

Trustee Area 3

*Sphere of Influence

Page 2 Date 11-19-2019 16:59 hours

SANITATION REPAY AREA	n/a
ROAD DISTRICT	MID
REFUSE AREA	Waste Management, Inc.
ZONES OF BENEFIT	CSA 11 Parks and Recreation
COUNTY SERVICE AREA 9A	CSA-9A
COUNTY SERVICE AREA 9B	CSA-9B
COUNTY SERVICE AREA 9C	CSA-9C
COUNTY SERVICE AREA 9D	Zone 2
ROAD MAINT. COUNTY SERVICE AREA	n/a
ROAD MAINT. COUNTY SERVICE AREA SOI*	n/a
COUNTY SERVICE AREA 38	CSA-38
COUNTY SERVICE AREA 38 SOI*	CSA-38-SOI
COUNTY SERVICE AREA 53	CSA-53
COUNTY SERVICE AREA 53 SOI*	CSA-53-SOI
HAZARDS & G	GEOPHYSICAL
FAULT ZONE	n/a
DFIRM PANEL NUMBER	06087C0351E
FLOODWAY	n/a
FLOOD ZONE	n/a
STATE RESPONSE AREA	LRA
HIGH FIRE HAZARD AREA	n/a
FIRE SERVICE AREA	Central FPD
FIRE HAZARD AREA	No
SOIL EXPANSIVE	Yes
SOIL PERMEABILITY	Low to Very Low Permeability HydroGroups C/D
GEOLOGIC PALEONTOLOGIC	No
MINERAL RESOURCES	No
MINERAL CLASS	MRZ-4
MINERAL DESIGNATION	n/a
SPECIAL [DISTRICTS
FIRE DISTRICT	Central FPD
FIRE DISTRICT SOI*	Central FPD SOI
WATER DISTRICT	n/a
WATER DISTRICT SOI*	n/a
PAJARO VALLEY WATER MGMT AGENCY	n/a
SANITATION DISTRICT	Santa Cruz Sanitation District
SANITATION DISTRICT SOI*	CSA 12 Septic Maintenance; Santa Cruz Sanitation District
FLOOD CONTROL DISTRICT	Flood Control Zone 5

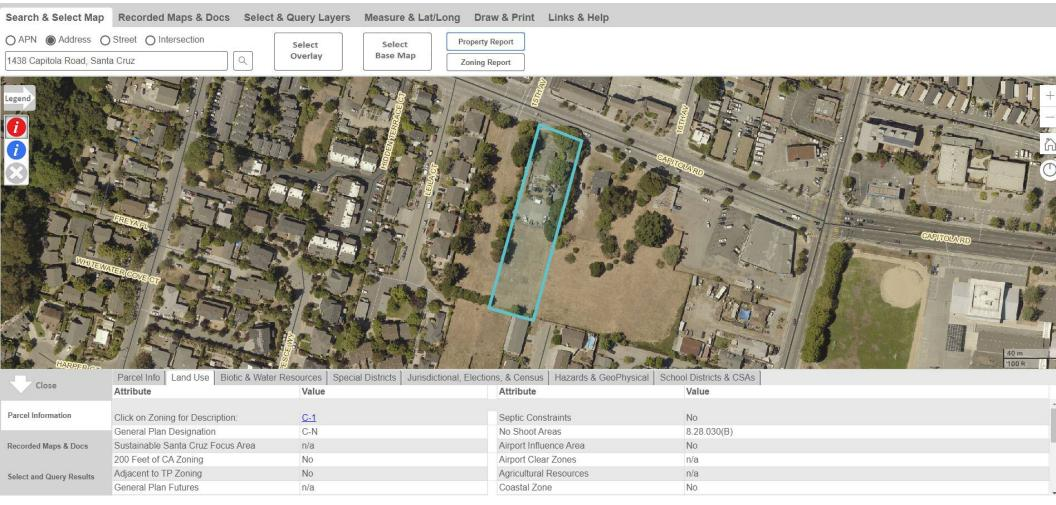
*Sphere of Influence

Page 3 Date 11-19-2019 16:59 hours

RECREATION DISTRICT	CSA 11 Parks and Recreation	
PAJARO VALLEY CEMETARY DISTRICT	n/a	
PAJARO VALLEY CEMETARY DISTRICT SOI*	n/a	
PORT DISTRICT	Santa Cruz Port District	
RESOURCE CONSERVATION DISTRICT	Resource Conservation District	
MID-PENINSULA OPEN SPACE DISTRICT	n/a	
WATER SERVICE AREAS	Santa Cruz	
JURISDICTIONAL		
SUPERVISORIAL DISTRICT	Supervisorial District 1	
CITY LIMITS	n/a	
CITY LIMITS SOI*	n/a	
STATE ASSEMBLY DISTRICT	CA State Assembly District 29	
US CONGRESSIONAL DISTRICT	US Congress District 20	
US SENATE DISTRICT	SENATE-17	
VOTER PRECINCT	10070	
POSTAL ZIP CODE	95062	

*Sphere of Influence

Page 4 Date 11-19-2019 16:59 hours



PARCEL IN	IFORMATION
APN	02674113
ESTIMATED ACREAGE	0.9900
ESTIMATED SQ. FT.	43124.4000
SITUS ADDRESS	1438 CAPITOLA RD
SITUS CITY STATE ZIP	SANTA CRUZ, CA 95062-2911
OWNER NAME	Data not Publicly Available
OWNER ADDRESS	Data not Publicly Available
OWNER CITY STATE ZIP	Data not Publicly Available
HOME OWNER EXEMPTION	
ASSESSOR USE CODE	922
ASSESSOR USE CODE DESCRIPTION	922-COUNTY SHOP/YARDS
MAP BOOK	026
TAX CODE AREA	82-040
LAND USE &	GENERAL PLAN
ZONING	C-1
200ft of CA ZONING	No
ADJACENT TO TP ZONING	No
GENERAL PLAN DESIGNATION	C-N
GENERAL PLAN DESIGNATION DESCRIP.	Neighborhood Commercial
GENERAL PLAN FUTURES	n/a
GENERAL PLAN PUBLIC FACILITIES	n/a
GENERAL PLAN PUBLIC FACILITIES DESCRIP.	n/a
GENERAL PLAN PARKS	n/a
GENERAL PLAN SPECIAL COMMUNITIES	n/a
GENERAL PLAN SPECIAL COMMUNITIES DESCRIP.	n/a
GENERAL PLAN BOUNDARIES	LIVE OAK
GENERAL PLAN SCENIC AREAS	n/a
WITHIN RURAL SERVICES LINE	No
WITHIN URBAN SERVICES LINE	Yes
ARCHEOLOGICAL RESOURCES	No
EXISTING PARKS	n/a
AIRPORT CLEAR ZONES	n/a
AGRICULTURAL RESOURCES	n/a
NO SHOOT AREAS	8.28.030(B)
COASTAL ZONE	No
COASTAL ZONE RESIDENTIAL EXCLUSION	n/a

DISCLAIMER: The maps and tabular data used on this web site have been compiled from many different sources. The accuracy of the individual map layers varies significantly, and some layers do not align exactly with others. In the urban areas, the parcel maps are generally accurate within five to ten feet of their true geographic coordinates, but in the rural areas, the maps may be accurate to only within three hundred feet. Due to the limitations of the mapped information, field studies and information from site inspections may be used to supplement or replace mapped information. With these limitations, the County of Santa Cruz disclaims any responsibility for the accuracy or correctness of the maps and data. This disclaimer is exclusive and in lieu of any warranties, fitness for particular purpose, and/or any other type of warranty, whether expressed or implied. The maps and data available at this site reflect mapped land use information as provided by the Santa Cruz County Planning Department. You are advised to contact the Santa Cruz County Planning Department (Zoning Counter at 454-2130, afternoons only) for further explanation of the land use regulations for a particular designation.

*Sphere of Influence

Page 1 Date 11-19-2019 17:00 hours

COASTAL ZONE APPEAL JURISDICTION	n/a	
CODE COMPLIANCE AREA	CCA-MID COUNTY	
PLANNER TEAM AREA	MID COUNTY-PLANNING TEAM AREA	
ENVIRONMENTAL PLANNER TEAM AREA	North Coast & Live Oak	
SPECIAL DESIGN REVIEW	n/a	
BUILDING INSPECTION AREA	BLDINS-AREA3	
400 ft. INDEX GRID	105-400GRID	
USGS GRID	SOQUEL-USGS	
AIRPORT INFLUENCE AREA	No	
PLACEHOLDER	n/a	
BIOTIC AND WAT	FER RESOURCES	
TIMBER RESOURCES	No	
GRASSLANDS	No	
RIPARIAN WOODLANDS	No	
BIOTIC RESOURCES	No	
SPECIAL FOREST	No	
SANDHILL HABITAT	n/a	
SANDHILLS IPHCP	n/a	
FISHERY RESOURCE	n/a	
GROUND WATER RECHARGE	No	
BASINS	Soquel	
WATERSHEDS	Arana-Rodeo	
RESERVOIR PROTECTION	No	
WATER SUPPLY WATERSHED	No	
LEAST DISTURBED WATERSHED	No	
STREAM NAME	n/a	
STREAM TYPE	n/a	
LAKE NAME	n/a	
EVAPO-TRANS	39	
SCHOOL DISTRICTS & C	SCHOOL DISTRICTS & COUNTY SERVICE AREAS	
HIGH SCHOOL DISTRICT	Santa Cruz High School District	
BOARD OF EDUCATION TRUSTEES	Board of Education Trustee Area 2	
SAN LORENZO TRUSTEES	n/a	
PAJARO VALLEY TRUSTEES	n/a	
SCHOOL DISTRICT	Live Oak	
CABRILLO COLLEGE TRUSTEES	Cabrillo College Trustee Area 3	
SANTA CRUZ CITY TRUSTEES	Santa Cruz City Schools Trustee Area 2; Santa Cruz City Schools	

Trustee Area 3

*Sphere of Influence

Page 2 Date 11-19-2019 17:00 hours

SANITATION REPAY AREA	n/a
ROAD DISTRICT	MID
REFUSE AREA	Waste Management, Inc.
ZONES OF BENEFIT	CSA 11 Parks and Recreation
COUNTY SERVICE AREA 9A	CSA-9A
COUNTY SERVICE AREA 9B	CSA-9B
COUNTY SERVICE AREA 9C	CSA-9C
COUNTY SERVICE AREA 9D	Zone 2
ROAD MAINT. COUNTY SERVICE AREA	n/a
ROAD MAINT. COUNTY SERVICE AREA SOI*	n/a
COUNTY SERVICE AREA 38	CSA-38
COUNTY SERVICE AREA 38 SOI*	CSA-38-SOI
COUNTY SERVICE AREA 53	CSA-53
COUNTY SERVICE AREA 53 SOI*	CSA-53-SOI
HAZARDS & G	GEOPHYSICAL
FAULT ZONE	n/a
DFIRM PANEL NUMBER	06087C0351E
FLOODWAY	n/a
FLOOD ZONE	n/a
STATE RESPONSE AREA	LRA
HIGH FIRE HAZARD AREA	n/a
FIRE SERVICE AREA	Central FPD
FIRE HAZARD AREA	No
SOIL EXPANSIVE	Yes
SOIL PERMEABILITY	Low to Very Low Permeability HydroGroups C/D
GEOLOGIC PALEONTOLOGIC	No
MINERAL RESOURCES	No
MINERAL CLASS	MRZ-4
MINERAL DESIGNATION	n/a
SPECIAL [DISTRICTS
FIRE DISTRICT	Central FPD
FIRE DISTRICT SOI*	Central FPD SOI
WATER DISTRICT	n/a
WATER DISTRICT SOI*	n/a
PAJARO VALLEY WATER MGMT AGENCY	n/a
SANITATION DISTRICT	Santa Cruz Sanitation District
SANITATION DISTRICT SOI*	CSA 12 Septic Maintenance; Santa Cruz Sanitation District
FLOOD CONTROL DISTRICT	Flood Control Zone 5

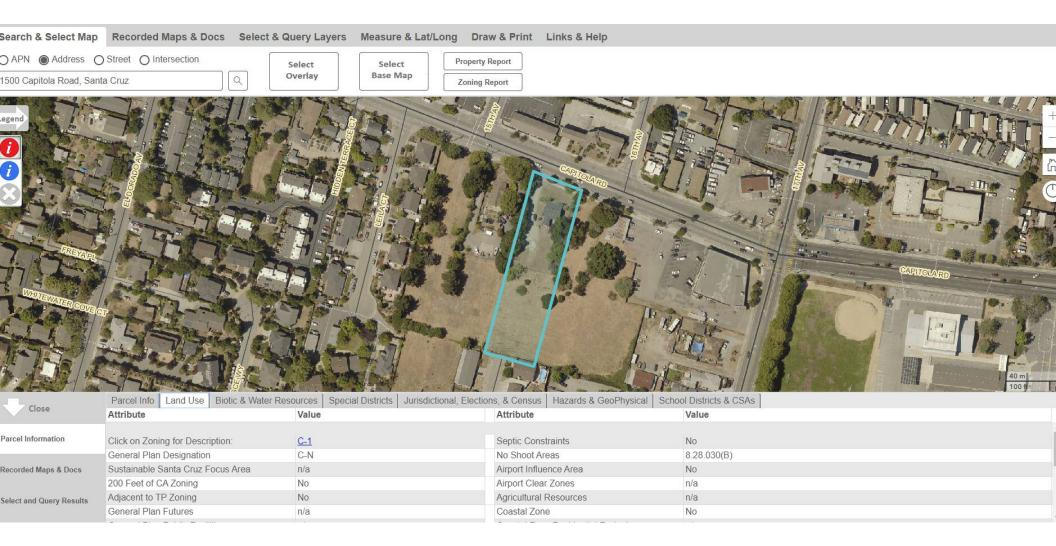
*Sphere of Influence

Page 3 Date 11-19-2019 17:00 hours

RECREATION DISTRICT	CSA 11 Parks and Recreation	
PAJARO VALLEY CEMETARY DISTRICT	n/a	
PAJARO VALLEY CEMETARY DISTRICT SOI*	n/a	
PORT DISTRICT	Santa Cruz Port District	
RESOURCE CONSERVATION DISTRICT	Resource Conservation District	
MID-PENINSULA OPEN SPACE DISTRICT	n/a	
WATER SERVICE AREAS	Santa Cruz	
JURISDICTIONAL		
SUPERVISORIAL DISTRICT	Supervisorial District 1	
CITY LIMITS	n/a	
CITY LIMITS SOI*	n/a	
STATE ASSEMBLY DISTRICT	CA State Assembly District 29	
US CONGRESSIONAL DISTRICT	US Congress District 20	
US SENATE DISTRICT	SENATE-17	
VOTER PRECINCT	10070	
POSTAL ZIP CODE	95062	

*Sphere of Influence

Page 4 Date 11-19-2019 17:00 hours



PARCEL INFORMATION		
APN	02674114	
ESTIMATED ACREAGE	1.0770	
ESTIMATED SQ. FT.	46914.1200	
SITUS ADDRESS	1500 CAPITOLA RD	
SITUS CITY STATE ZIP	SANTA CRUZ, CA 95062-2912	
OWNER NAME	Data not Publicly Available	
OWNER ADDRESS	Data not Publicly Available	
OWNER CITY STATE ZIP	Data not Publicly Available	
HOME OWNER EXEMPTION		
ASSESSOR USE CODE	921	
ASSESSOR USE CODE DESCRIPTION	921-COUNTY BUILDING	
MAP BOOK	026	
TAX CODE AREA	82-040	
LAND USE & G	SENERAL PLAN	
ZONING	C-1	
200ft of CA ZONING	No	
ADJACENT TO TP ZONING	No	
GENERAL PLAN DESIGNATION	C-N	
GENERAL PLAN DESIGNATION DESCRIP.	Neighborhood Commercial	
GENERAL PLAN FUTURES	n/a	
GENERAL PLAN PUBLIC FACILITIES	n/a	
GENERAL PLAN PUBLIC FACILITIES DESCRIP.	n/a	
GENERAL PLAN PARKS	n/a	
GENERAL PLAN SPECIAL COMMUNITIES	n/a	
GENERAL PLAN SPECIAL COMMUNITIES DESCRIP.	n/a	
GENERAL PLAN BOUNDARIES	LIVE OAK	
GENERAL PLAN SCENIC AREAS	n/a	
WITHIN RURAL SERVICES LINE	No	
WITHIN URBAN SERVICES LINE	Yes	
ARCHEOLOGICAL RESOURCES	No	
EXISTING PARKS	n/a	
AIRPORT CLEAR ZONES	n/a	
AGRICULTURAL RESOURCES	n/a	
NO SHOOT AREAS	8.28.030(B)	
COASTAL ZONE	No	
COASTAL ZONE RESIDENTIAL EXCLUSION	n/a	

DISCLAIMER: The maps and tabular data used on this web site have been compiled from many different sources. The accuracy of the individual map layers varies significantly, and some layers do not align exactly with others. In the urban areas, the parcel maps are generally accurate within five to ten feet of their true geographic coordinates, but in the rural areas, the maps may be accurate to only within three hundred feet. Due to the limitations of the mapped information, field studies and information from site inspections may be used to supplement or replace mapped information. With these limitations, the County of Santa Cruz disclaims any responsibility for the accuracy or correctness of the maps and data. This disclaimer is exclusive and in lieu of any warranties, fitness for particular purpose, and/or any other type of warranty, whether expressed or implied. The maps and data available at this site reflect mapped land use information as provided by the Santa Cruz County Planning Department. You are advised to contact the Santa Cruz County Planning Department (Zoning Counter at 454-2130, afternoons only) for further explanation of the land use regulations for a particular designation.

*Sphere of Influence

Page 1 Date 11-19-2019 16:31 hours

COASTAL ZONE APPEAL JURISDICTION	n/a	
CODE COMPLIANCE AREA	CCA-MID COUNTY	
PLANNER TEAM AREA	MID COUNTY-PLANNING TEAM AREA	
ENVIRONMENTAL PLANNER TEAM AREA	North Coast & Live Oak	
SPECIAL DESIGN REVIEW	n/a	
BUILDING INSPECTION AREA	BLDINS-AREA3	
400 ft. INDEX GRID	105-400GRID	
USGS GRID	SOQUEL-USGS	
AIRPORT INFLUENCE AREA	No	
PLACEHOLDER	n/a	
BIOTIC AND WAT	FER RESOURCES	
TIMBER RESOURCES	No	
GRASSLANDS	No	
RIPARIAN WOODLANDS	No	
BIOTIC RESOURCES	No	
SPECIAL FOREST	No	
SANDHILL HABITAT	n/a	
SANDHILLS IPHCP	n/a	
FISHERY RESOURCE	n/a	
GROUND WATER RECHARGE	No	
BASINS	Soquel	
WATERSHEDS	Arana-Rodeo	
RESERVOIR PROTECTION	No	
WATER SUPPLY WATERSHED	No	
LEAST DISTURBED WATERSHED	No	
STREAM NAME	n/a	
STREAM TYPE	n/a	
LAKE NAME	n/a	
EVAPO-TRANS	39	
SCHOOL DISTRICTS & C	SCHOOL DISTRICTS & COUNTY SERVICE AREAS	
HIGH SCHOOL DISTRICT	Santa Cruz High School District	
BOARD OF EDUCATION TRUSTEES	Board of Education Trustee Area 2	
SAN LORENZO TRUSTEES	n/a	
PAJARO VALLEY TRUSTEES	n/a	
SCHOOL DISTRICT	Live Oak	
CABRILLO COLLEGE TRUSTEES	Cabrillo College Trustee Area 3	
SANTA CRUZ CITY TRUSTEES	Santa Cruz City Schools Trustee Area 2; Santa Cruz City Schools	

Trustee Area 3

*Sphere of Influence

Page 2 Date 11-19-2019 16:31 hours

SANITATION REPAY AREA	n/a
ROAD DISTRICT	MID
REFUSE AREA	Waste Management, Inc.
ZONES OF BENEFIT	CSA 11 Parks and Recreation
COUNTY SERVICE AREA 9A	CSA-9A
COUNTY SERVICE AREA 9B	CSA-9B
COUNTY SERVICE AREA 9C	CSA-9C
COUNTY SERVICE AREA 9D	Zone 2
ROAD MAINT. COUNTY SERVICE AREA	n/a
ROAD MAINT. COUNTY SERVICE AREA SOI*	n/a
COUNTY SERVICE AREA 38	CSA-38
COUNTY SERVICE AREA 38 SOI*	CSA-38-SOI
COUNTY SERVICE AREA 53	CSA-53
COUNTY SERVICE AREA 53 SOI*	CSA-53-SOI
HAZARDS & G	GEOPHYSICAL
FAULT ZONE	n/a
DFIRM PANEL NUMBER	06087C0351E
FLOODWAY	n/a
FLOOD ZONE	n/a
STATE RESPONSE AREA	LRA
HIGH FIRE HAZARD AREA	n/a
FIRE SERVICE AREA	Central FPD
FIRE HAZARD AREA	No
SOIL EXPANSIVE	Yes
SOIL PERMEABILITY	Low to Very Low Permeability HydroGroups C/D
GEOLOGIC PALEONTOLOGIC	No
MINERAL RESOURCES	No
MINERAL CLASS	MRZ-4
MINERAL DESIGNATION	n/a
SPECIAL [DISTRICTS
FIRE DISTRICT	Central FPD
FIRE DISTRICT SOI*	Central FPD SOI
WATER DISTRICT	n/a
WATER DISTRICT SOI*	n/a
PAJARO VALLEY WATER MGMT AGENCY	n/a
SANITATION DISTRICT	Santa Cruz Sanitation District
SANITATION DISTRICT SOI*	CSA 12 Septic Maintenance; Santa Cruz Sanitation District
FLOOD CONTROL DISTRICT	Flood Control Zone 5

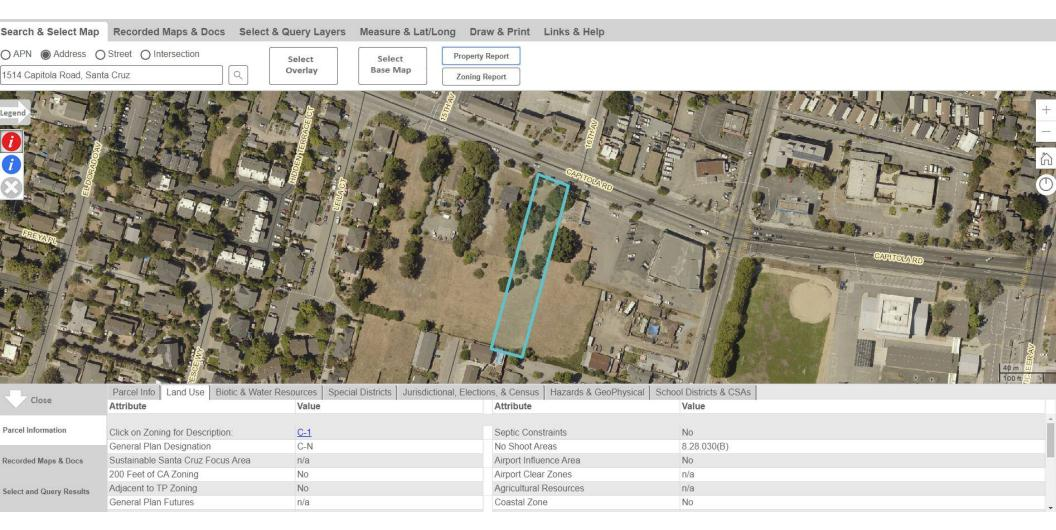
*Sphere of Influence

Page 3 Date 11-19-2019 16:31 hours

RECREATION DISTRICT	CSA 11 Parks and Recreation	
PAJARO VALLEY CEMETARY DISTRICT	n/a	
PAJARO VALLEY CEMETARY DISTRICT SOI*	n/a	
PORT DISTRICT	Santa Cruz Port District	
RESOURCE CONSERVATION DISTRICT	Resource Conservation District	
MID-PENINSULA OPEN SPACE DISTRICT	n/a	
WATER SERVICE AREAS	Santa Cruz	
JURISDICTIONAL		
SUPERVISORIAL DISTRICT	Supervisorial District 1	
CITY LIMITS	n/a	
CITY LIMITS SOI*	n/a	
STATE ASSEMBLY DISTRICT	CA State Assembly District 29	
US CONGRESSIONAL DISTRICT	US Congress District 20	
US SENATE DISTRICT	SENATE-17	
VOTER PRECINCT	10070	
POSTAL ZIP CODE	95062	

*Sphere of Influence

Page 4 Date 11-19-2019 16:31 hours



PARCEL INFORMATION		
APN	02674115	
ESTIMATED ACREAGE	0.6640	
ESTIMATED SQ. FT.	28923.8400	
SITUS ADDRESS	1514 CAPITOLA RD	
SITUS CITY STATE ZIP	SANTA CRUZ, CA 95062-2912	
OWNER NAME	Data not Publicly Available	
OWNER ADDRESS	Data not Publicly Available	
OWNER CITY STATE ZIP	Data not Publicly Available	
HOME OWNER EXEMPTION		
ASSESSOR USE CODE	921	
ASSESSOR USE CODE DESCRIPTION	921-COUNTY BUILDING	
MAP BOOK	026	
TAX CODE AREA	82-040	
LAND USE & C	SENERAL PLAN	
ZONING	C-1	
200ft of CA ZONING	No	
ADJACENT TO TP ZONING	No	
GENERAL PLAN DESIGNATION	C-N	
GENERAL PLAN DESIGNATION DESCRIP.	Neighborhood Commercial	
GENERAL PLAN FUTURES	n/a	
GENERAL PLAN PUBLIC FACILITIES	n/a	
GENERAL PLAN PUBLIC FACILITIES DESCRIP.	n/a	
GENERAL PLAN PARKS	n/a	
GENERAL PLAN SPECIAL COMMUNITIES	n/a	
GENERAL PLAN SPECIAL COMMUNITIES DESCRIP.	n/a	
GENERAL PLAN BOUNDARIES	LIVE OAK	
GENERAL PLAN SCENIC AREAS	n/a	
WITHIN RURAL SERVICES LINE	No	
WITHIN URBAN SERVICES LINE	Yes	
ARCHEOLOGICAL RESOURCES	No	
EXISTING PARKS	n/a	
AIRPORT CLEAR ZONES	n/a	
AGRICULTURAL RESOURCES	n/a	
NO SHOOT AREAS	8.28.030(B)	
COASTAL ZONE	No	
COASTAL ZONE RESIDENTIAL EXCLUSION	n/a	

DISCLAIMER: The maps and tabular data used on this web site have been compiled from many different sources. The accuracy of the individual map layers varies significantly, and some layers do not align exactly with others. In the urban areas, the parcel maps are generally accurate within five to ten feet of their true geographic coordinates, but in the rural areas, the maps may be accurate to only within three hundred feet. Due to the limitations of the mapped information, field studies and information from site inspections may be used to supplement or replace mapped information. With these limitations, the County of Santa Cruz disclaims any responsibility for the accuracy or correctness of the maps and data. This disclaimer is exclusive and in lieu of any warranties, fitness for particular purpose, and/or any other type of warranty, whether expressed or implied. The maps and data available at this site reflect mapped land use information as provided by the Santa Cruz County Planning Department. You are advised to contact the Santa Cruz County Planning Department (Zoning Counter at 454-2130, afternoons only) for further explanation of the land use regulations for a particular designation.

*Sphere of Influence

Page 1 Date 11-19-2019 17:05 hours

COASTAL ZONE APPEAL JURISDICTION	n/a	
CODE COMPLIANCE AREA	CCA-MID COUNTY	
PLANNER TEAM AREA	MID COUNTY-PLANNING TEAM AREA	
ENVIRONMENTAL PLANNER TEAM AREA	North Coast & Live Oak	
SPECIAL DESIGN REVIEW	n/a	
BUILDING INSPECTION AREA	BLDINS-AREA3	
400 ft. INDEX GRID	105-400GRID	
USGS GRID	SOQUEL-USGS	
AIRPORT INFLUENCE AREA	No	
PLACEHOLDER	n/a	
BIOTIC AND WATER RESOURCES		
TIMBER RESOURCES	No	
GRASSLANDS	No	
RIPARIAN WOODLANDS	No	
BIOTIC RESOURCES	No	
SPECIAL FOREST	No	
SANDHILL HABITAT	n/a	
SANDHILLS IPHCP	n/a	
FISHERY RESOURCE	n/a	
GROUND WATER RECHARGE	No	
BASINS	Soquel	
WATERSHEDS	Arana-Rodeo	
RESERVOIR PROTECTION	No	
WATER SUPPLY WATERSHED	No	
LEAST DISTURBED WATERSHED	No	
STREAM NAME	n/a	
STREAM TYPE	n/a	
LAKE NAME	n/a	
EVAPO-TRANS	39	
SCHOOL DISTRICTS	S & COUNTY SERVICE AREAS	
HIGH SCHOOL DISTRICT	Santa Cruz High School District	
BOARD OF EDUCATION TRUSTEES	Board of Education Trustee Area 2	
SAN LORENZO TRUSTEES	n/a	
PAJARO VALLEY TRUSTEES	n/a	
SCHOOL DISTRICT	Live Oak	
CABRILLO COLLEGE TRUSTEES	Cabrillo College Trustee Area 3	
SANTA CRUZ CITY TRUSTEES	Santa Cruz City Schools Trustee Area 2; Santa Cruz City Schools Trustee	

*Sphere of Influence

Page 2 Date 11-19-2019 17:05 hours

SANITATION REPAY AREA	n/a
ROAD DISTRICT	MID
REFUSE AREA	Waste Management, Inc.
ZONES OF BENEFIT	CSA 11 Parks and Recreation
COUNTY SERVICE AREA 9A	CSA-9A
COUNTY SERVICE AREA 9B	CSA-9B
COUNTY SERVICE AREA 9C	CSA-9C
COUNTY SERVICE AREA 9D	Zone 2
ROAD MAINT. COUNTY SERVICE AREA	n/a
ROAD MAINT. COUNTY SERVICE AREA SOI*	n/a
COUNTY SERVICE AREA 38	CSA-38
COUNTY SERVICE AREA 38 SOI*	CSA-38-SOI
COUNTY SERVICE AREA 53	CSA-53
COUNTY SERVICE AREA 53 SOI*	CSA-53-SOI
HAZARDS & C	SEOPHYSICAL
FAULT ZONE	n/a
DFIRM PANEL NUMBER	06087C0351E
FLOODWAY	n/a
FLOOD ZONE	n/a
STATE RESPONSE AREA	LRA
HIGH FIRE HAZARD AREA	n/a
FIRE SERVICE AREA	Central FPD
FIRE HAZARD AREA	No
SOIL EXPANSIVE	Yes
SOIL PERMEABILITY	Low to Very Low Permeability HydroGroups C/D
GEOLOGIC PALEONTOLOGIC	No
MINERAL RESOURCES	No
MINERAL CLASS	MRZ-4
MINERAL DESIGNATION	n/a
SPECIAL I	DISTRICTS
FIRE DISTRICT	Central FPD
FIRE DISTRICT SOI*	Central FPD SOI
WATER DISTRICT	n/a
WATER DISTRICT SOI*	n/a
PAJARO VALLEY WATER MGMT AGENCY	n/a
SANITATION DISTRICT	Santa Cruz Sanitation District
SANITATION DISTRICT SOI*	CSA 12 Septic Maintenance; Santa Cruz Sanitation District
FLOOD CONTROL DISTRICT	Flood Control Zone 5

*Sphere of Influence

Page 3 Date 11-19-2019 17:05 hours

RECREATION DISTRICT	CSA 11 Parks and Recreation	
PAJARO VALLEY CEMETARY DISTRICT	n/a	
PAJARO VALLEY CEMETARY DISTRICT SOI*	n/a	
PORT DISTRICT	Santa Cruz Port District	
RESOURCE CONSERVATION DISTRICT	Resource Conservation District	
MID-PENINSULA OPEN SPACE DISTRICT	n/a	
WATER SERVICE AREAS	Santa Cruz	
JURISDICTIONAL		
SUPERVISORIAL DISTRICT	Supervisorial District 1	
CITY LIMITS	n/a	
CITY LIMITS SOI*	n/a	
STATE ASSEMBLY DISTRICT	CA State Assembly District 29	
US CONGRESSIONAL DISTRICT	US Congress District 20	
US SENATE DISTRICT	SENATE-17	
VOTER PRECINCT	10070	
POSTAL ZIP CODE	95062	

Page 4 Date 11-19-2019 17:05 hours

^{*}Sphere of Influence